



SOUTH ELEVATION
PYDTTM







Þ & âä → å M [-ä @c|[@MÒ ¨°Ø

Ü & âä ¼ å M [-ä @c | [@MÒed-éØ

Ú ] ãâ à

Û | {• ä M& [âbàæMol → æ | c]

(Ü) å ãâ]] M¦ ã-à ~ à Mâãä | \ ç

Ù { ^ | ~ | • | ã~â~ä M(1â\ àã]

(V) | '] ä¦ [àæMol √ æ| c]

{ âRTÜ æ-dfıè\$Miò6

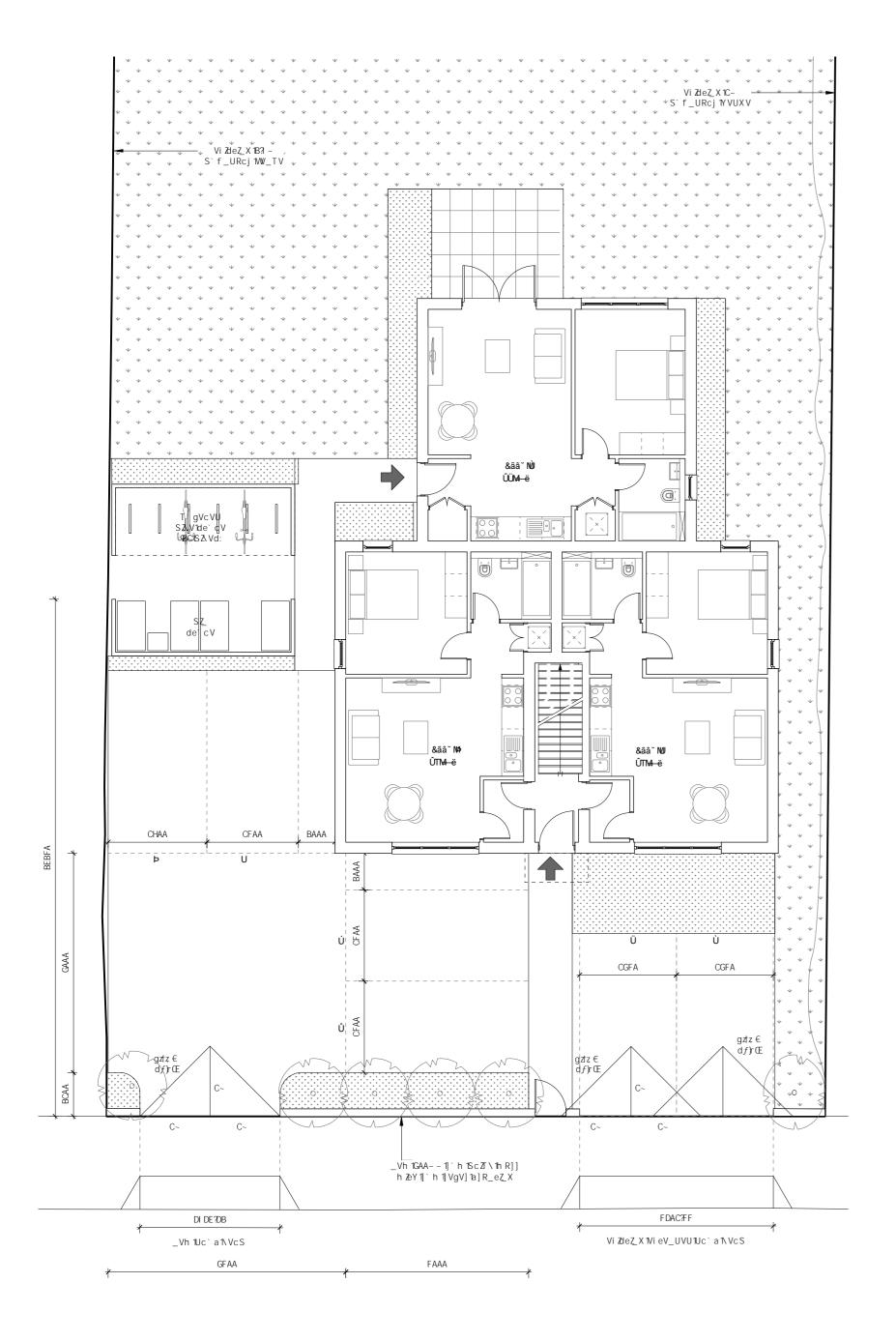
**Proposed Elevations** 

a ērēð c ı@a8f Nyl...-iè\$Myl8ë"≔Nalð

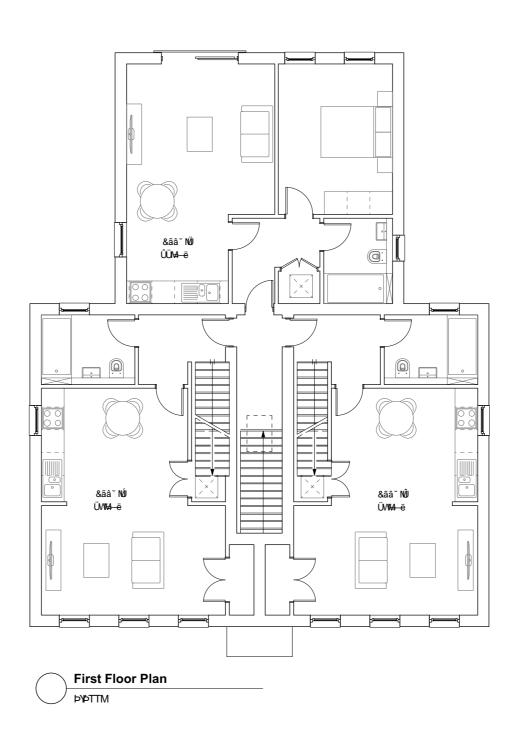
×.

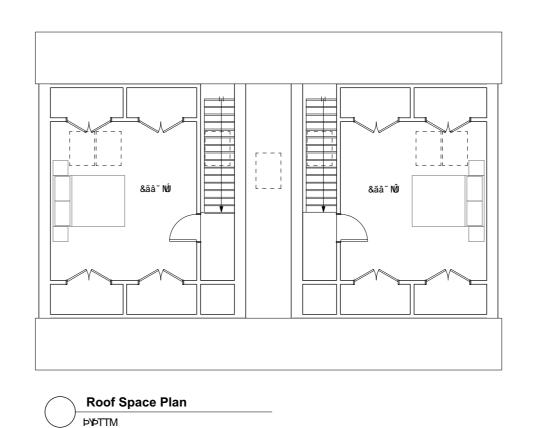
{ −8ë ‡ðM≀ðë 18 North Avenue â†iè\$°8èR8èR ' dë " = | ` ÞÛM) \

PAUL] | | ` ^ | | ] à ARCHITECTS | 1:100 @ A2 ``"Nylði°ı8 ^ı\$`Nylð=""ðlv1"‡ éē̃5Nwl |fi-8-≗"Nwyl`ÚNxL;¦



**Ground Floor & Site Plan** Þ**Y**ÞTTM







Roof Plan

äereð Cin628f Nyl… ਜè\$M18ë" ≕N2lð { −8ë ‡ðM≀ðë

Append

18 North Avenue â†ıè\$°8èR8èR∵dë "= | ັÞÛNÞ}\

PAUL] | | ~ ^ | | ] à ARCHITECTS | 1:100 @ A2

``"Nylði°ı8 ^ı\$'Nylð=""ōN/l"‡éē̃5NWl |fi-8-="Nowl/"ÚNX¦¦